



### For substantially higherquality data, choose fuze go<sup>®</sup>.

Offering up to a six-fold improvement in images and data quality, fuze go<sup>®</sup> can work with data from any source, including satellites, drones, and security cameras.

We provide up-to-date, detailed, and timely image improvement at a lower cost than competing technologies.




#### **GET STARTED**

### fuze go® in action







fuze go<sup>®</sup> combines images from multiple sources to produce a single, superior image – one that reflects the best qualities of each of its sources.



fuze go - SceneSharp




Original LS-8 (SW-2, SW-1, N: 40m compared to fuze go  $^{\ensuremath{\mathbb{B}}}$  results 10m



WorldView-3 Resolution increase: from 7.5m to 0.3m

## fuze go® SAR Sharp

fuze go - SceneSharp



# **Make Better Decisions**

For sharper images and confident decisions backed by new data and insights, <u>get in touch</u>.



#### Corporate Headquarters Connect

SceneSharp Technologies Inc. 2 Garland Court, Suite 110 P.O. Box 4400 P: 506-461-7325 F: 506-206-4486 info@scenescharp.com fuze go - SceneSharp

